

Analysing site, and making sketch model pf main harbor

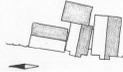


New regulation plan for Rognaldsvåg, opens up empty locations along the waterfront of the site





INNEBÆRT FOR ANNETTARBEID  
 HØRDE I HØRDE SØRSTAD  
 BEB. FOR ANNETTARBEID  
 BEB. FOR ANNETTARBEID



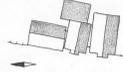
RØGNALDSVÅG I KINN PRAESTEGJELD  
 YTRE SUNDGJORD PÅSTI  
 SUMAEN NITJANDESTADTTE  
*Kenn Tinnelandsmønstre, Hilde Velle*

2


DET RØGNALDSVÅG SOM VI VIER I  
 DISSE TEGNINGENE, ER BESTRÆ  
 ETTER DETTE FISKEREETS LEVAND  
 FORTID  
 EIT SÅLVE AV DET LEVAND  
 RØGNALDSVÅG I DAG ER EIT HEIL  
 ANNA, DER DET VI HAR AVILT COP  
 IKKE ENKONS TJENER SOM KED  
 SKAP OG BEKFOR, HEIL PÅ Å FELL  
 NED  
 RØGNALDSVÅGER UNDER STERK AVOLKING  
 TRAK I FOLKES INNSITTE TILKAK  
 FOR Å FÅ BU DER,  
 Å HUELPE DESSE FOLKA I Å BEVARE  
 STEDET, VILLE VARE EIT HEIL  
 ANNA ARBEID PÅ, OSS ENN DETTE.

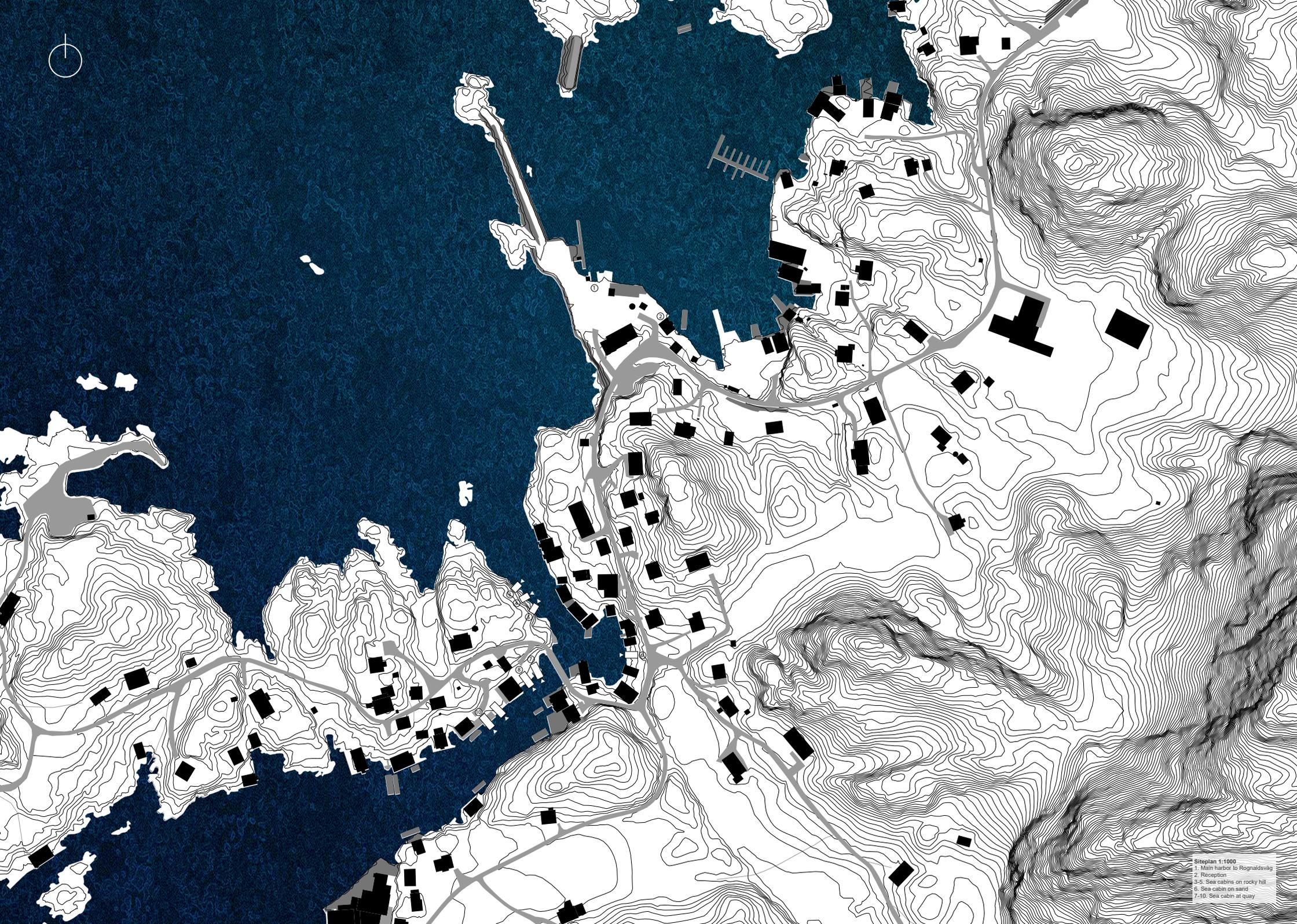


INNEBÆRT FOR ANNETTARBEID  
 HØRDE I HØRDE SØRSTAD  
 BEB. FOR ANNETTARBEID  
 BEB. FOR ANNETTARBEID



RØGNALDSVÅG I KINN PRAESTEGJELD  
 YTRE SUNDGJORD PÅSTI  
 SUMAEN NITJANDESTADTTE  
*Kenn Tinnelandsmønstre, Hilde Velle*

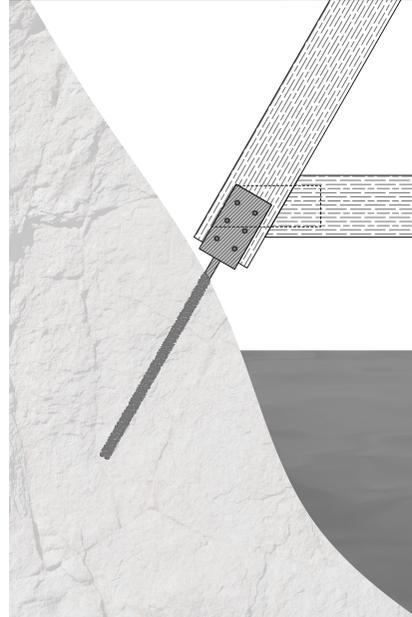
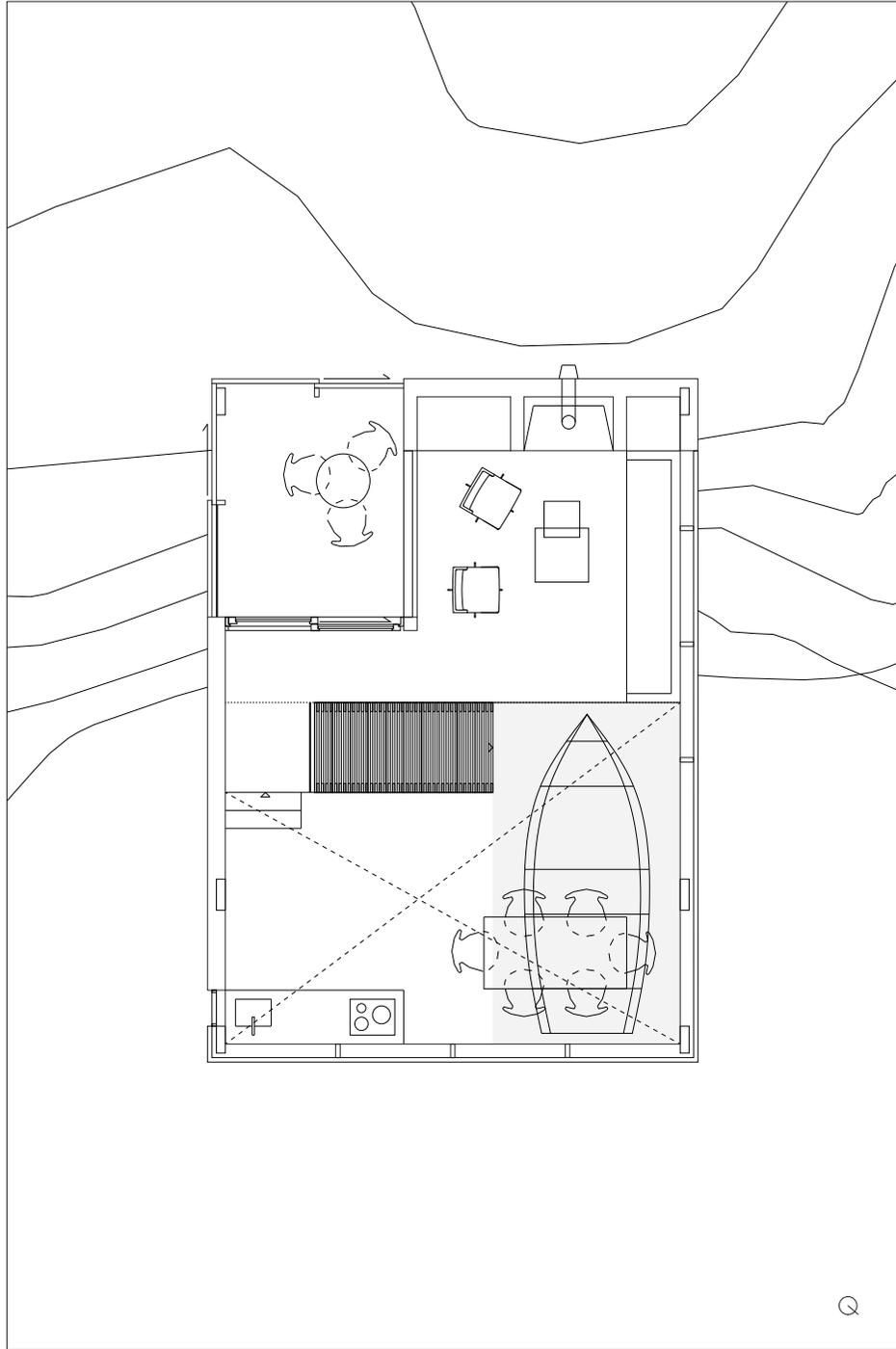




Siteplan 1:1000  
1. Main harbor to Rognaldsvåg  
2. Reception  
3-5. Sea cabins on rocky hill  
6. Sea cabin on sand  
7-10. Sea cabin at quay

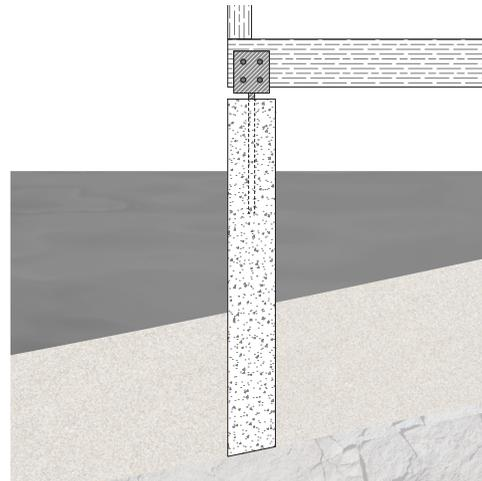

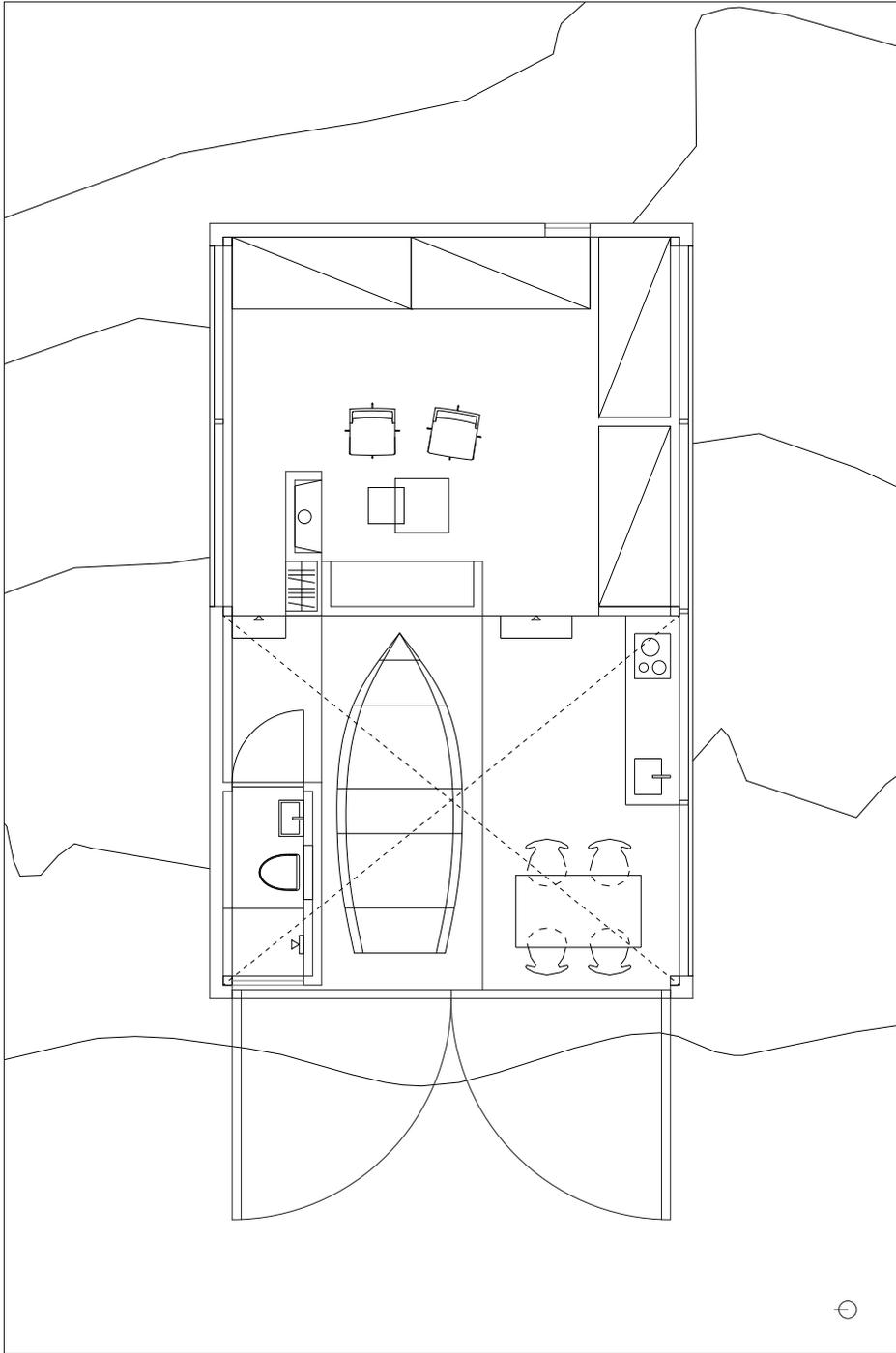


Cabin on rocky hill in context





Cabin on sandy ground in context





Cabin on quay in context

