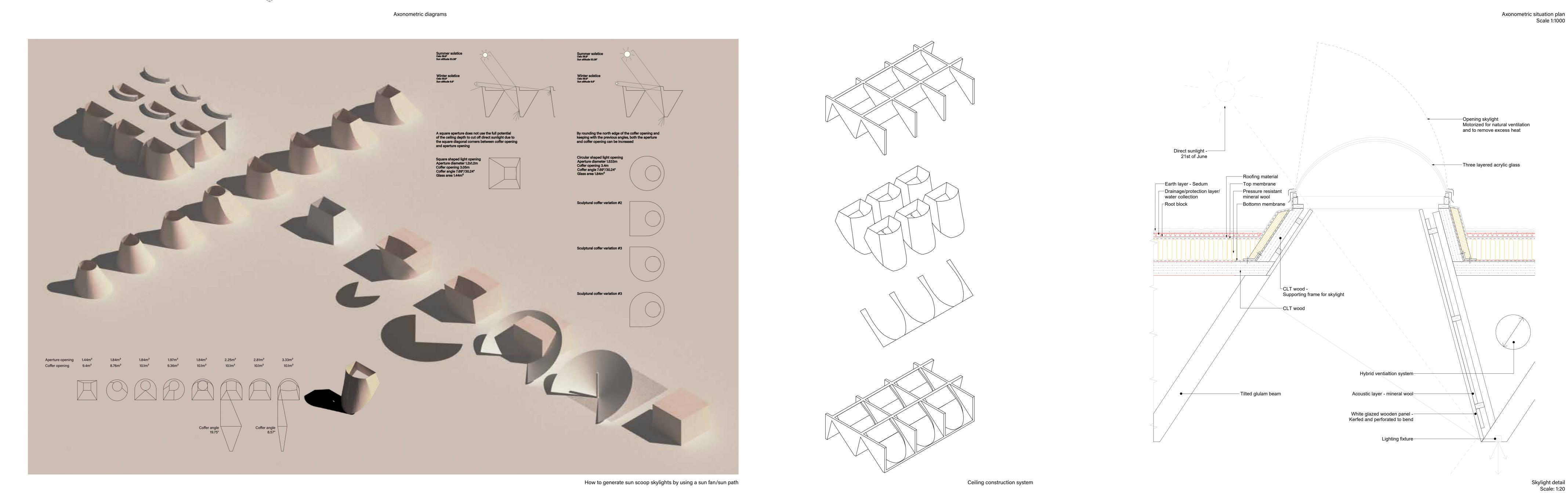
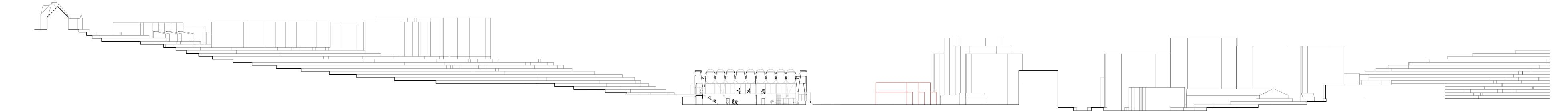


Situation plan Scale 1:2000

Axonometric represenation of the project elements








Transverse section of situation Scale: 1:500

Skylight detail Scale: 1:20

Scale 1:1000





Aller .

A. N.C.

~~~~~~



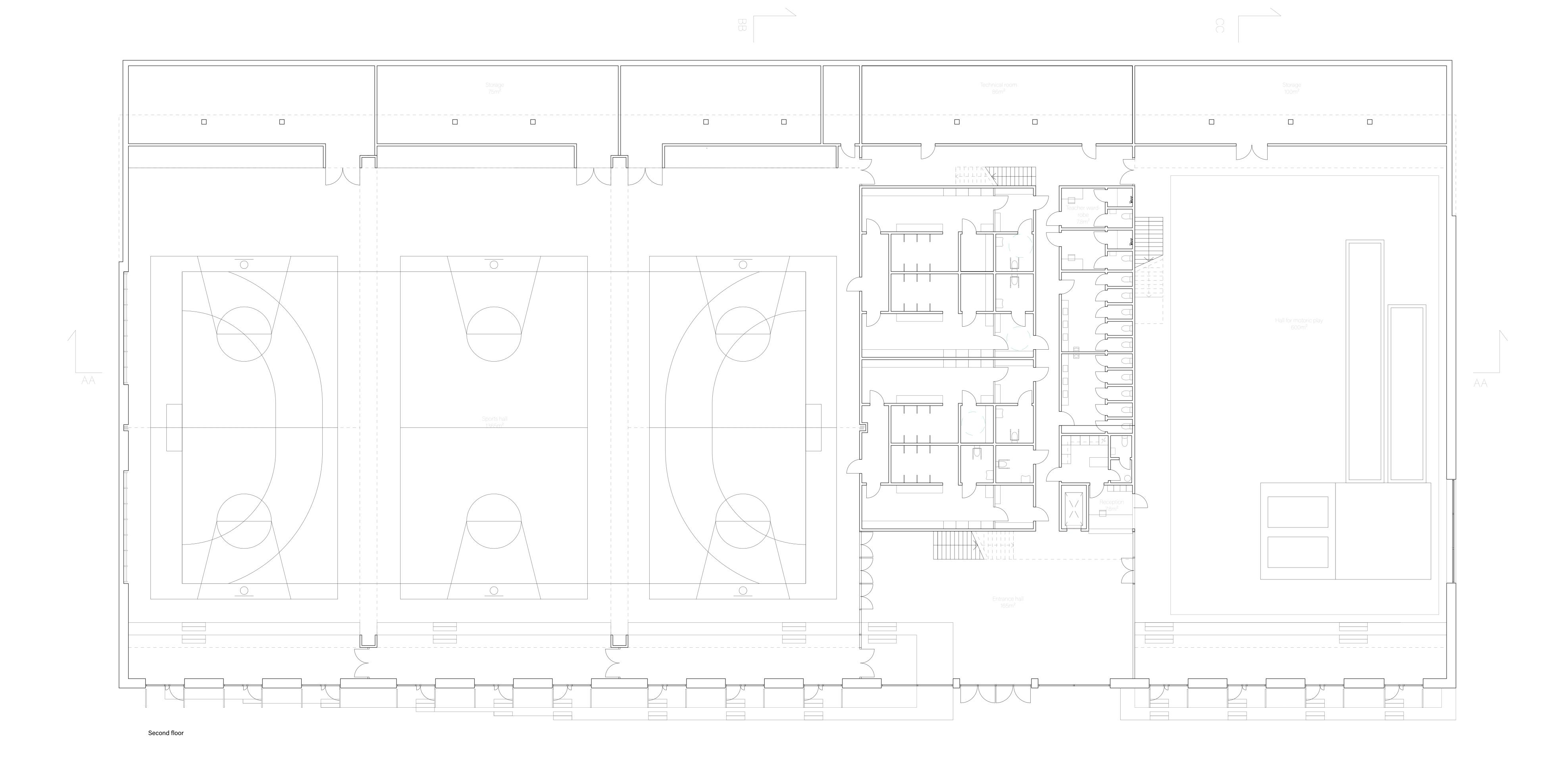
是我们

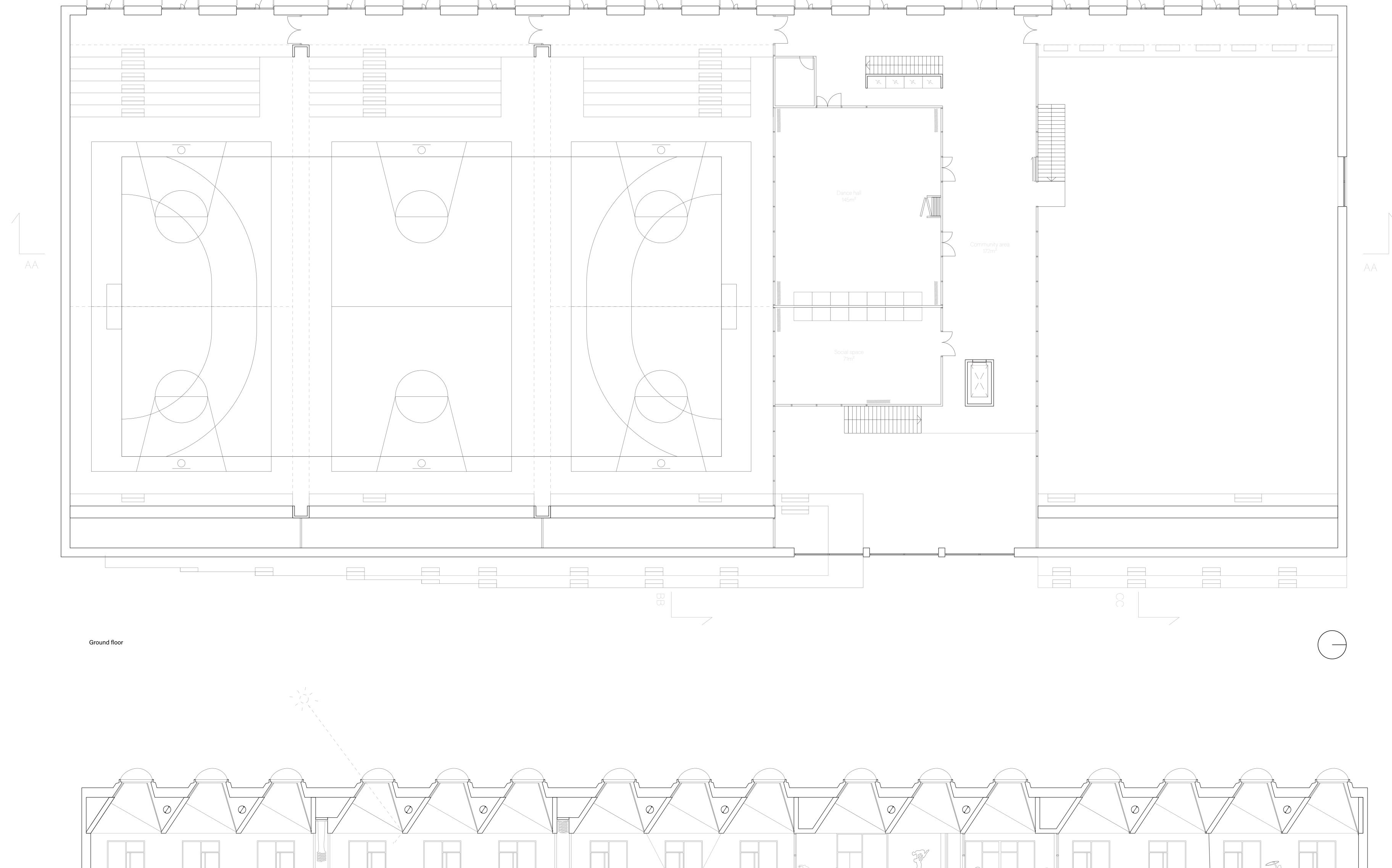
15

14111 ्राचार कि मिले से स a stateter 3.161 1918 33 L TE PROPERTY and the second second second Charles and the THIN. 11114 11111 1411 1.2.4.1 191-11-1-1-17 111111 (efelelelelelelele) 1202 1212 \* 1 2 1 1 1 1 ,特性相关 道想[計畫 비행하다 나는 Company of the second state of the second stat 4 4 4 4 4 the sector 1444 +1-1-1-1-4 -----4 . . . . Alternative State 100 No. of Concession, Name of Street, or other 12.4 Distance (Street Description) Management and a lot of the local division of the NAMES OF TAXABLE PARTY. A DECISION AND ADDRESS OF A ----and the owner where the party is not A DESCRIPTION OF TAXABLE PARTY. 1000 Contraction of the local distance of the loc 0.9 and the BB E-1.1 L.

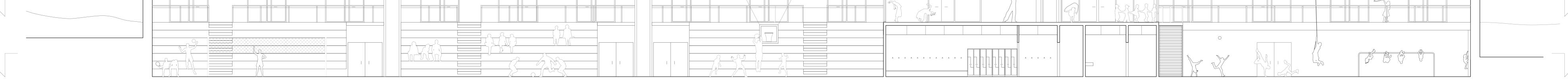




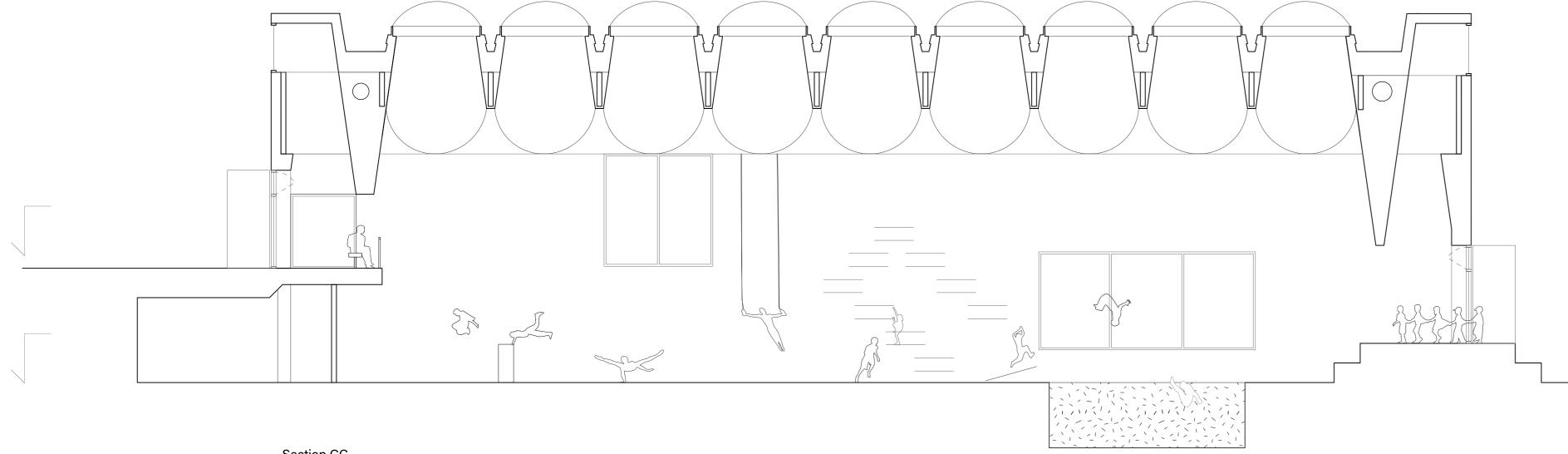


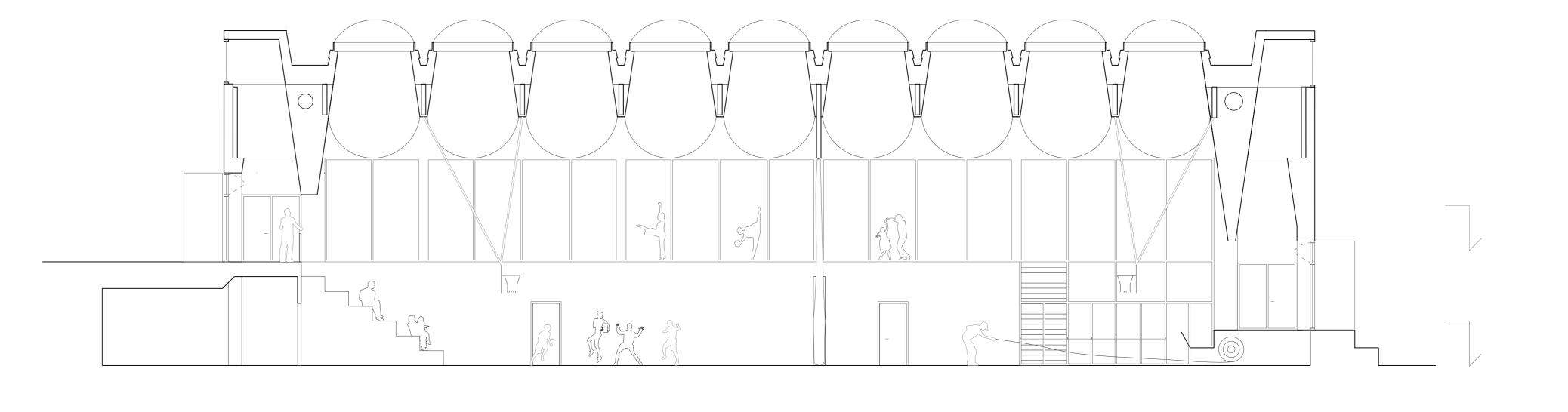


\_\_\_\_\_

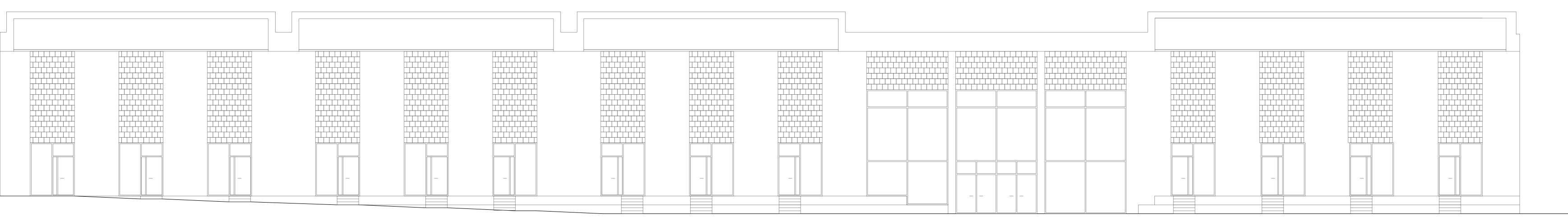


Section AA



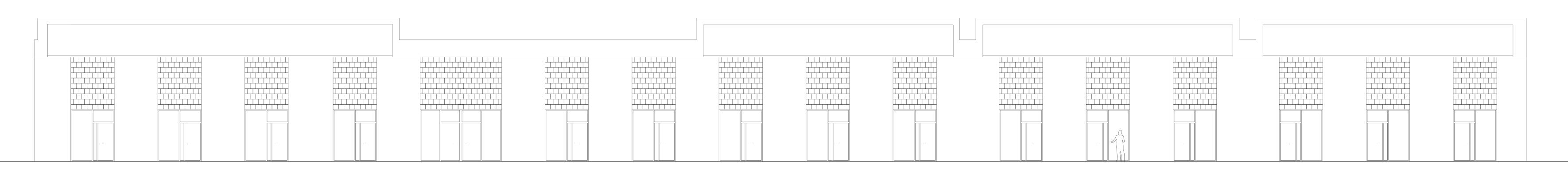


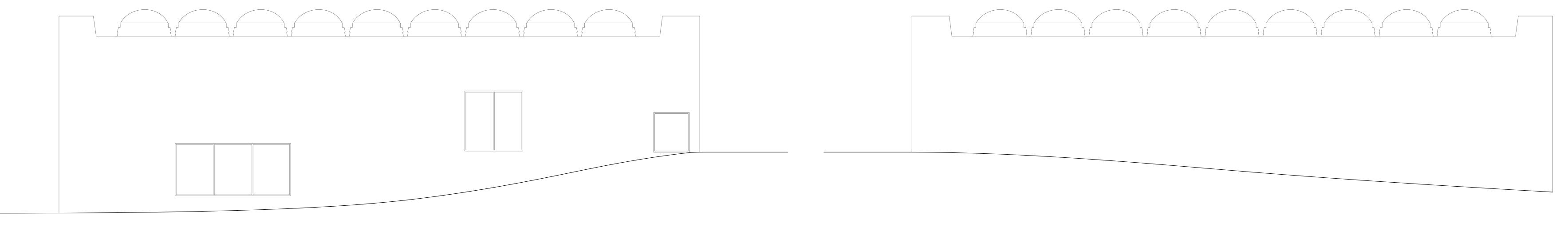
Section CC



Section BB

Elevation towards west





Elevation towards north

Elevation towards south