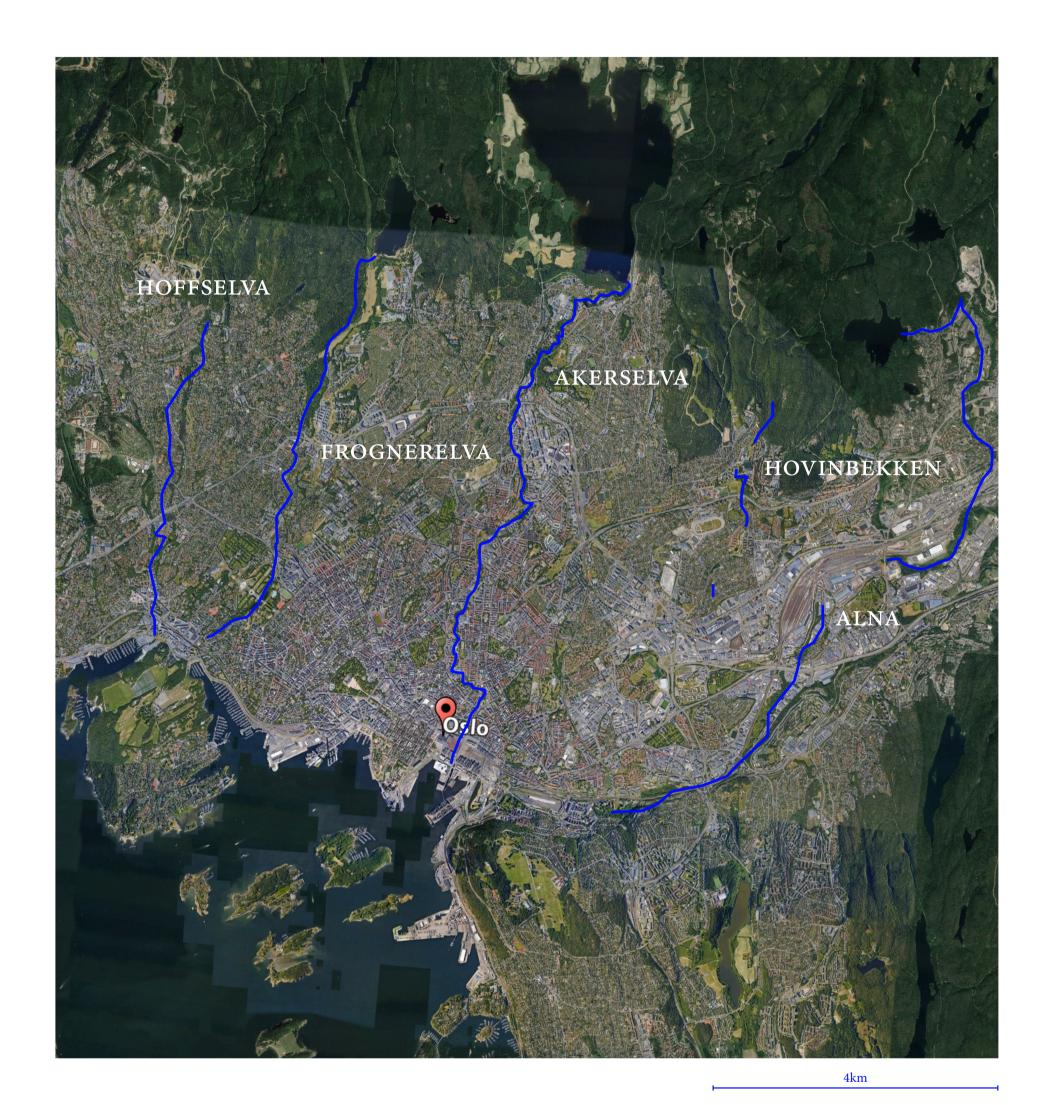
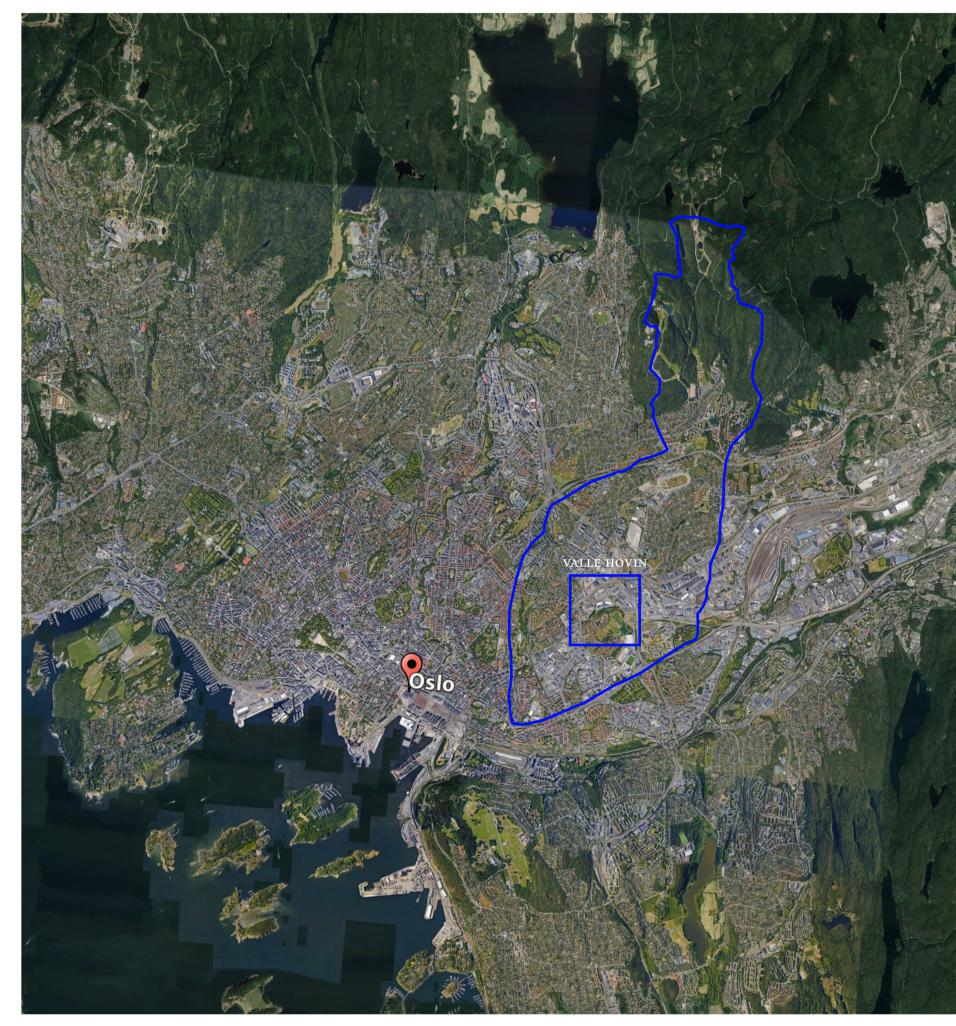

## LOCATION

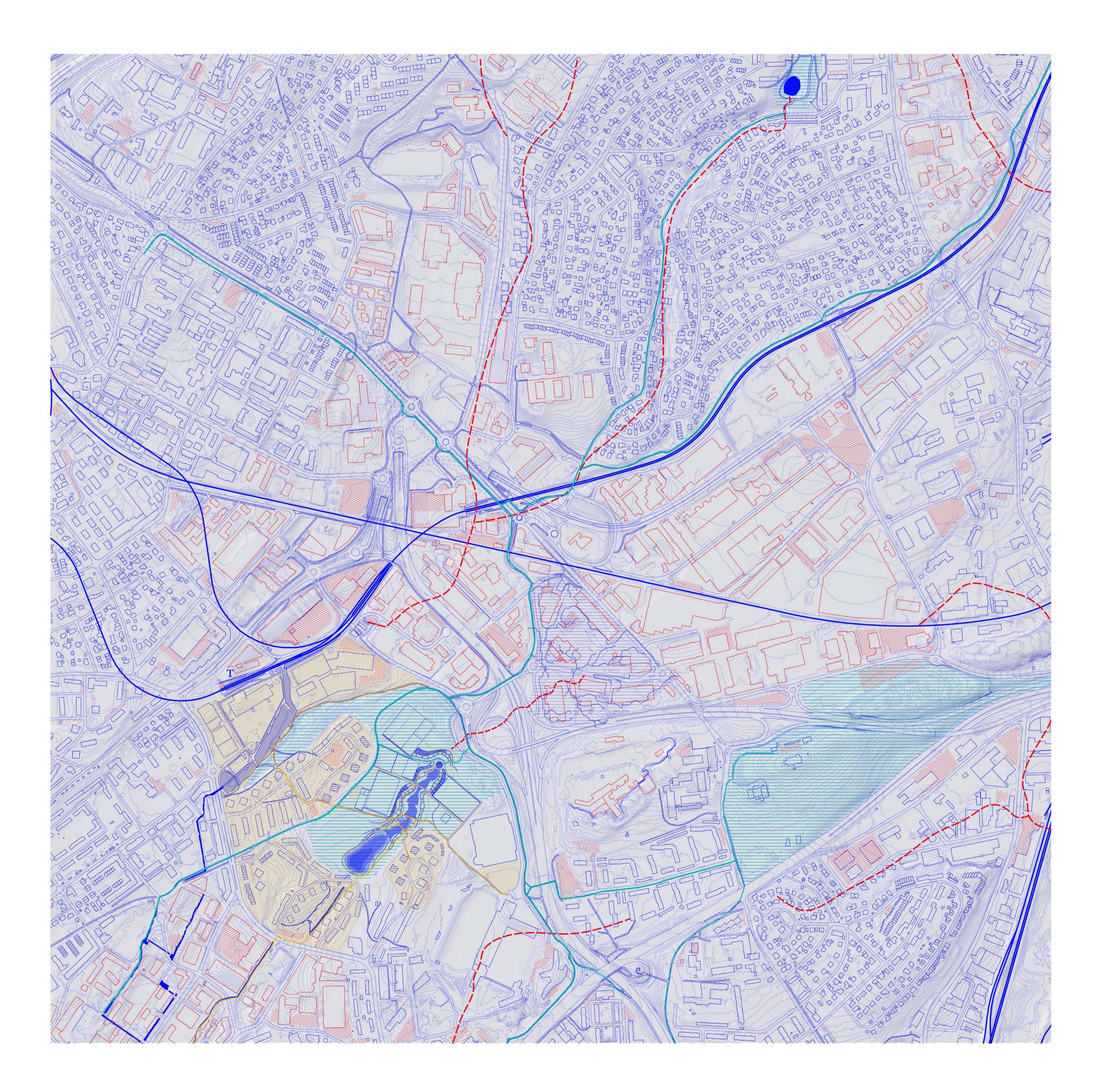






VALLE HOVIN
is a formal valley located in catchement area of Hovinbekken stream in Oslo,
Norway.





In the large context of Hovinbyen Valle Hovin is going to play crucial role in the community life therefore was important to connect it well with its surroundings. Due to disturbance of natural terrain, flowing towards the fjord by highway the connection with norther part of neighborhood is limited, nevertheless it is possible to connect the valley by a cycle path in the route of a piped stream. The main connection with the surroundings takes place vertically, where the valley forms a connection between the two housing estates and at the same time provides a sufficient path network between the sports fields, the arena and the sports halls.

The plan also shows the catchment area of the proposed design, located in future development area as a condition which is needed to be taken consideration in planing. Further downstream, the plan envisages the opening of a stream and connection to the ongoing construction of a residential housing estate with an open stream.

## LEGEND

