Diploma program updates

Title of the project: New Grønmo park

Diploma candidate: Yang Zhang (s101681)

Institute: Institute of Architecture

Main supervisor: Neven Fuchs Mikac

Second supervisor: Julie Aars

External supervisor: Thea Kvamme Hartmann

Many Many

CONTENTS:

- 1. Introduction
- 2. History
- 3. Intention
- 4. Program
- 5. Site
- 6. Delivery
- 7. Research

1. Introduction:

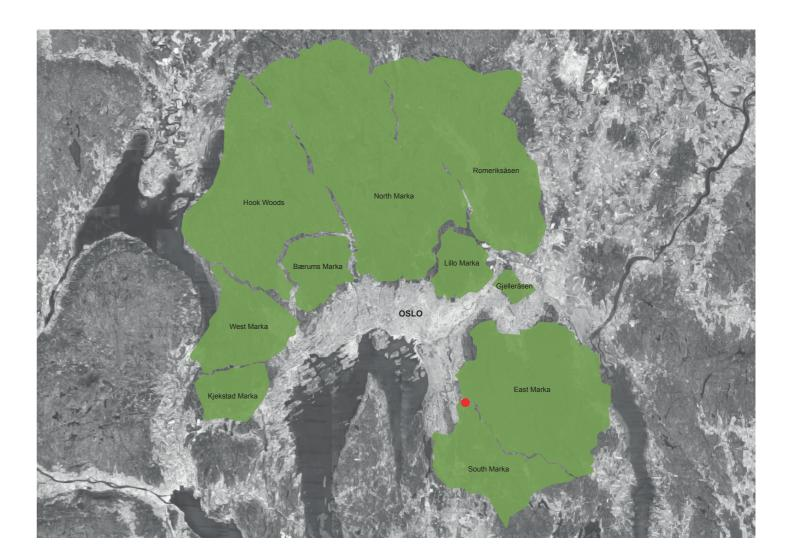
This project aims to transform the Grønmo area with large existing rubbish collection zones into a recreational park. At the same time, the current rubbish functions, material recycling, material composting and material sorting will be kept and be converted sustainable within the idea of the public park. The whole Grønmo area is around 42.5 hector. This transformation will reaffirm the qualities of river, forest, field site with the concept to infill new experiences into the area. There could be new activities in this area, including recycling learning classroom, birds watching, hiking, campfire festival, bicycle group gathering, picnic, Christmas tree market etc. This transformation project includes new organisation system of material collection, 2nd hand market, new organisation system of material sorting, new organisation of material composting, visitor centre, new system of contaminated water filtering. To be able to connect the area to the existing morphology and natural environment of South eastern of Oslo, this project is part of the effort to turn the contaminated areas around Oslo into a new landscape scenery. The task of the thesis is on the crossing section of landscape design, architecture infrastructure design and architecture design.

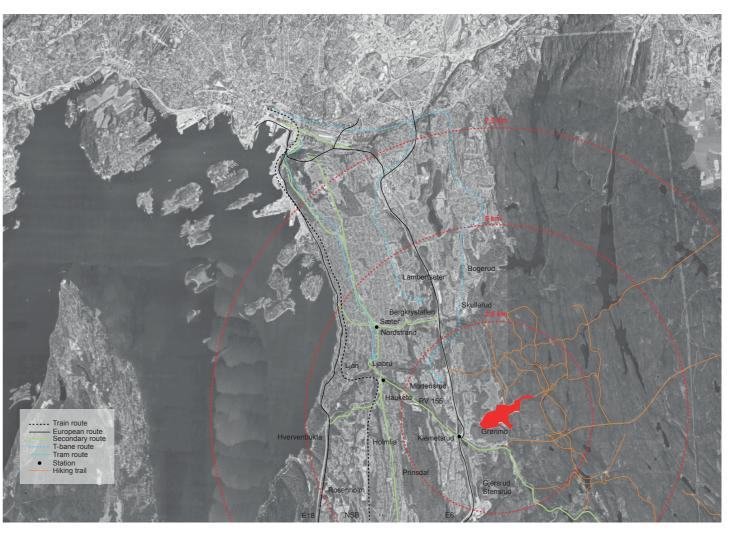
2. History

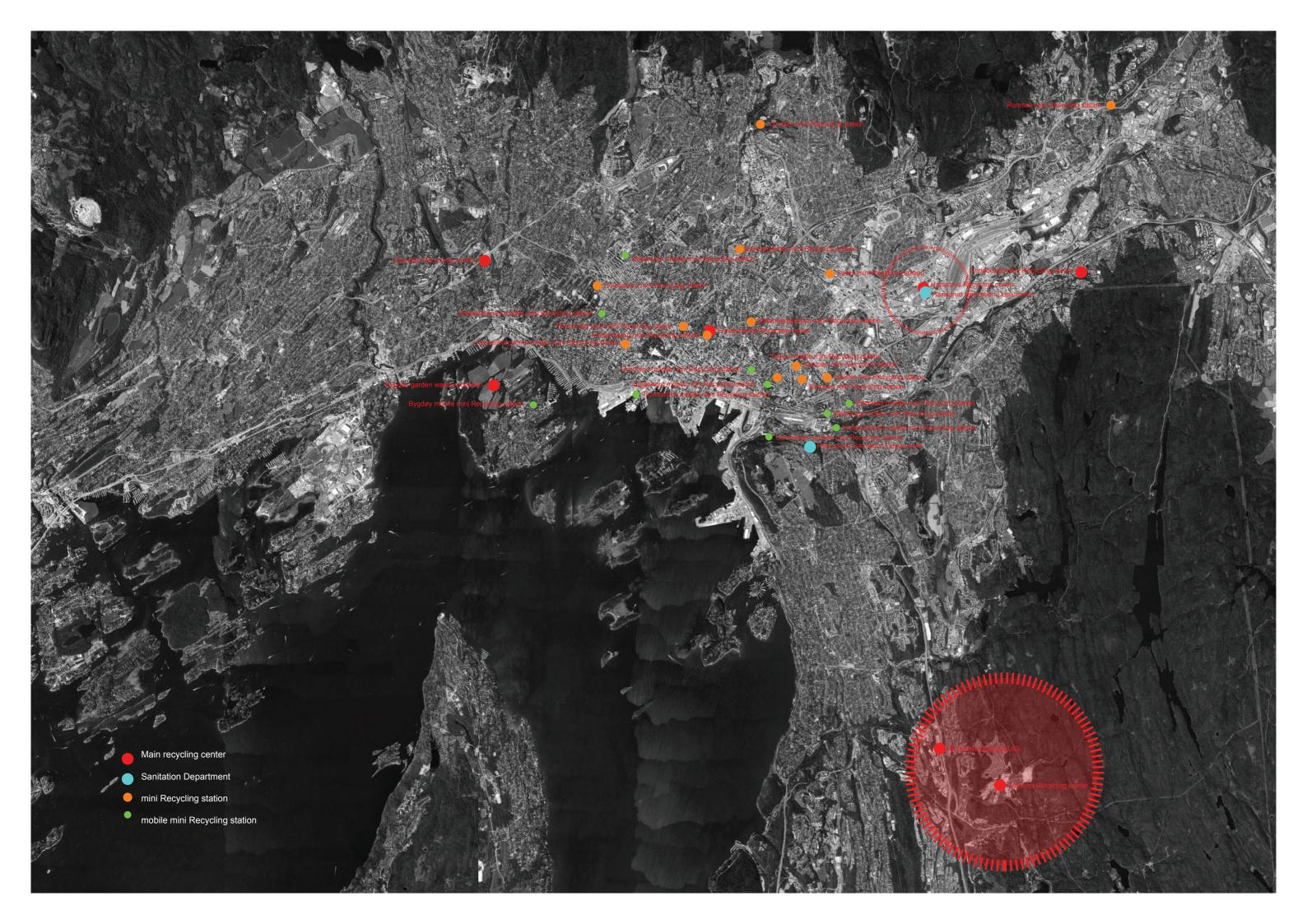
Grønmo is located in the south eastern part of Oslo in the district of Søndre Nordstrand approximately 12km southeast of the Oslo Centre. The size of the project site is around 42.5 hector, approximately to 1.5 times size of the Frogner Park. This area is close to Sørliveien on the west and Grønmo golf course on the north. On the south, east and partly north, this area is surrounded by Østmarka as an important gateway to the forest. It is close to the E6 highway. Many hiking trails start from here. It serves as good meeting places outside in the area between the noisy city life and the quiet forest.

Grønmo was entirely covered by forest in the past. But now it is a large rubbish collection and treatment area. The Grønmo landfilled used to be the largest one in Northern Europe. Having functioned as Oslo's main spot for the unwanted since 1969, Grønmo counted over 8 million cubic meters of trash. It was closed in 2009. Today the waste is covered by a thin piece of soil top cover with green dressed.

Right now, after the closure of the landfilled place, there are a recycling station, a sorting area and a composting plant on site.







3. Intention

On the level of architecture and on the level of landscape, Grønmo will be constructed as a new meeting area between the natural environment and the man-made artificial landscape. Grønmo will be given new identity through good coexistence between recreation, learning and municipal engineering facilities and recycle material treatment.

4. Program

A. Visitor center, ca. 600 m²

Restaurant and Cafe Small auditorium Small exhibition space Office

B. 2nd hand flea market, ca. 1000 m²

Outside space: temporary market space

Inside space: market shops

offices

meeting rooms

storage

equipment rooms

C. Material recycling area, ca. 9250 m²

Outside space: roof

Inside space: material collection containers area

administration office

storage

equipment rooms

D. Composting area, ca. 21400 m²

Operational equipment space
Curing and compost storage
Raw material storage
Composting pad

E. Material sorting and treatment area, ca. 7000 m²

Material sorting and treatment area Operational office


F. Landscape areas

Public area: parking area scenery platform gathering space skating plate landfilled park

Infrastructural landscape: warm water pond

oxidation pond
enhancement pond
leachate water pond
clean water pond
wetland area

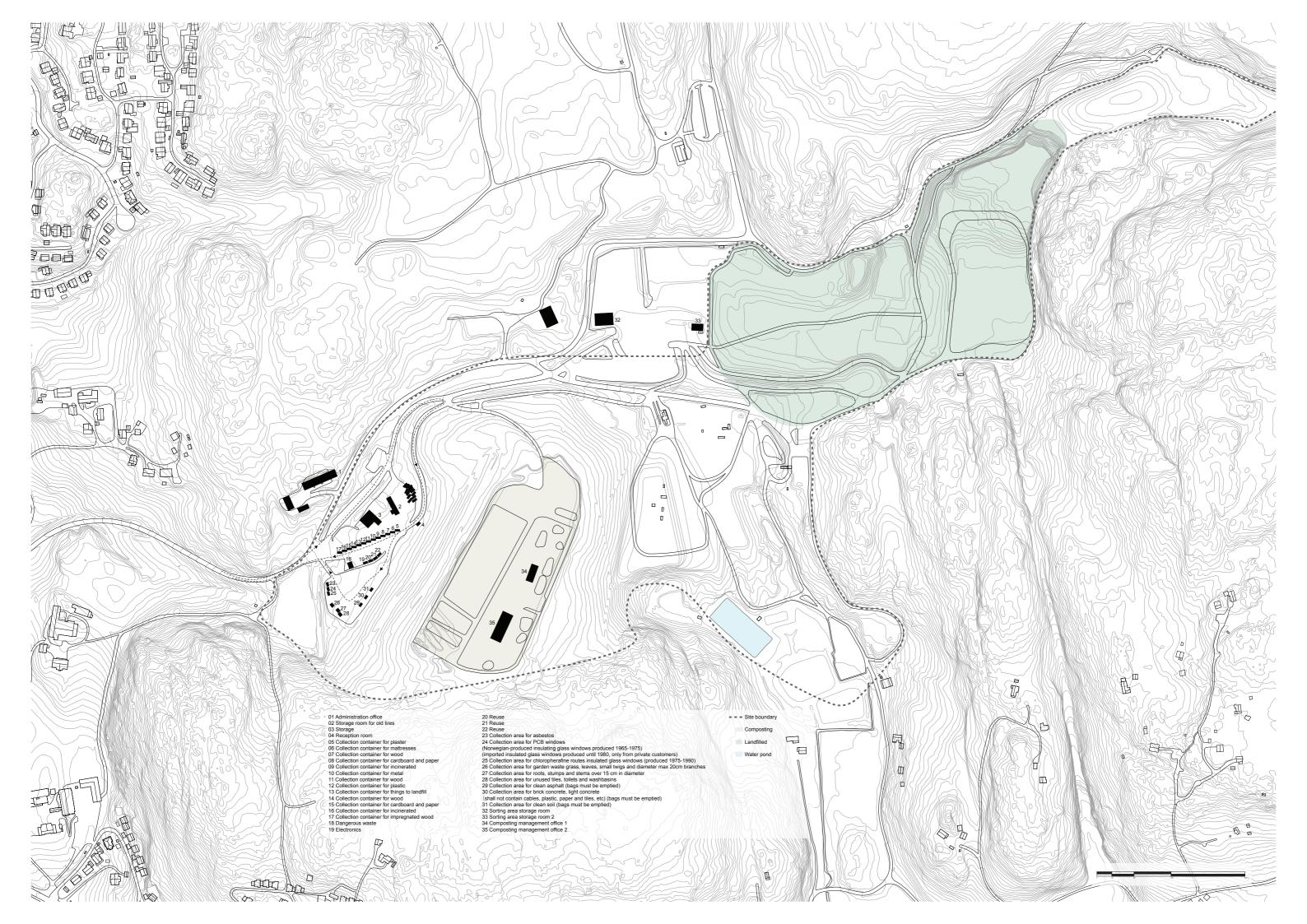
5. Site











6. Delivery

Situation plan: 1:2000

Plans and sections: 1:1000

Detailed plans and sections: 1:500 / 200

Situation model: 1:3000

Landscape model: 1:1000

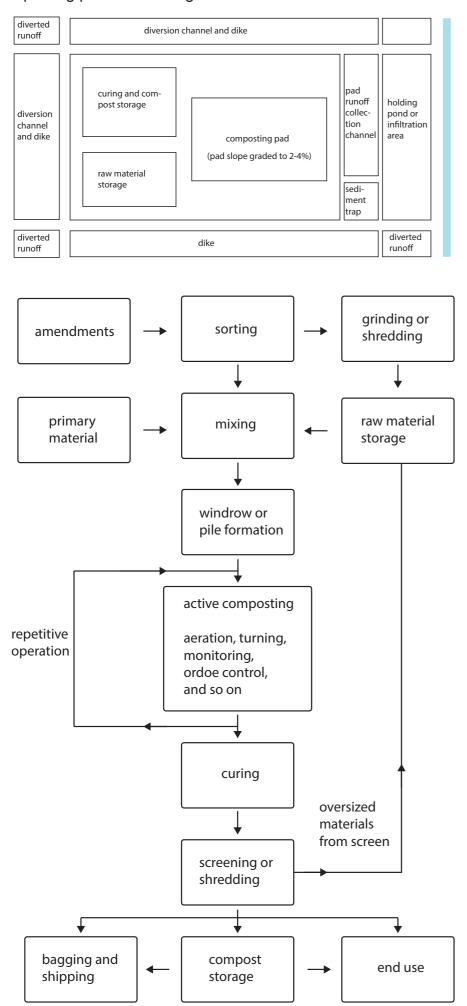
Detailed models: 1:500 / 200

Diagrams

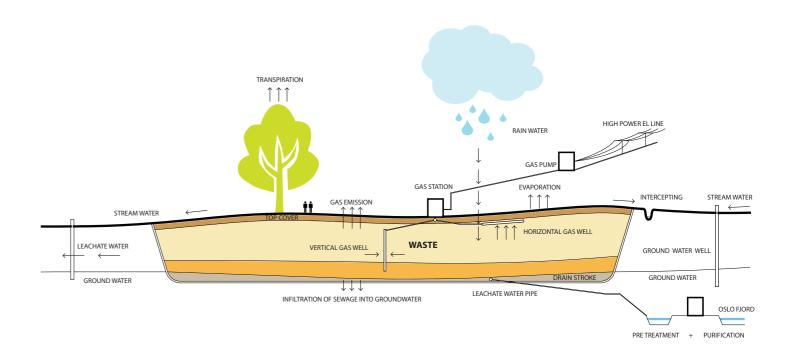
Book

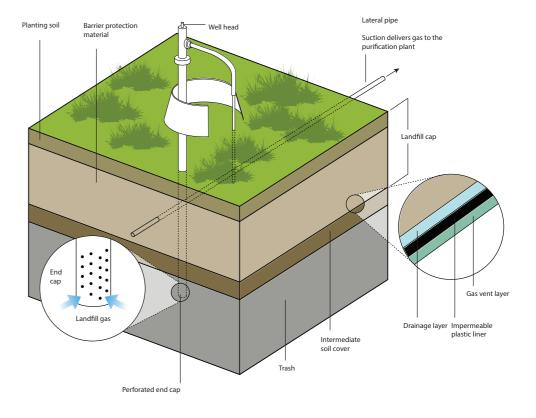
7. Research

Research about composting process and organization



Research about the landfilled

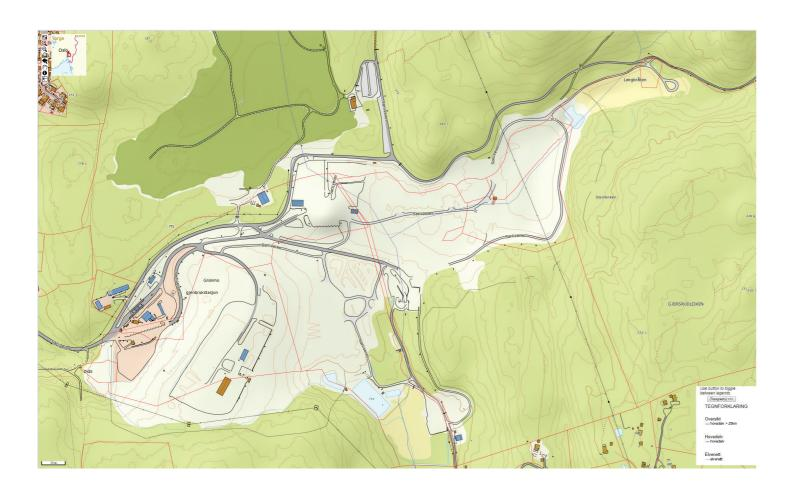




Picture source: New Yourk City Sanitation Department

Research about the water system on site





Research about the wind on site

Wind & weather statistics Oslo/Solveien - Windfinder

9/18/17, 1:57 PM

(https://www

app_id=1626 share&re**(hitt**)

share) url=

BACK TO MAPS (/#9/59.8567/10.7897)

Wind & weather statistics

Willa & Weather Statistic

Oslo/Solveien

5 kts
South-Southwest

Report from local weather station at 19:30 19:30 19:30 10:00 m

No severe weather warnings active

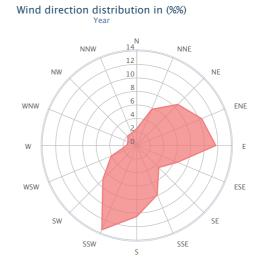
Report from local weather station at 19:30 19:30 10:00 m

Wind Forecast(/forecast/oslo_scalupient) recast(/weatherforecast/oslo_solveien) Tides(/tide/oslo_solveien) Webcams(/webcams/oslo_solveien) Webcams(/webcams/oslo_solveien) Webcams(/webcams/oslo_solveien)

Month of year	Jan	Feb	Mar	Apr	May	Jun	Jul	Aug	Sep	Oct	Nov	Dec	Year
	01	02	03	04	05	06	07	08	09	10	11	12	1-12
Dominant wind direction													
(Mixindd/woibalbidietecl: httmBeaufort (%)													
	1	1	3	4	5	4	2	1	2	2	1	1	2
Average Wind speed	_												
/wind/windspeed.htm) (kts)	3	2	4	4	5	4	4	3	3	4	3	3	3
Average air temp. (°C)	-2	1	5	10	15	19	22	19	16	9	4	0	10

WIND STATISTICS (/) Statistics based on observations taken between 05/20 Find weather station data in Excel format from our historical weather data in Excel format from our historical

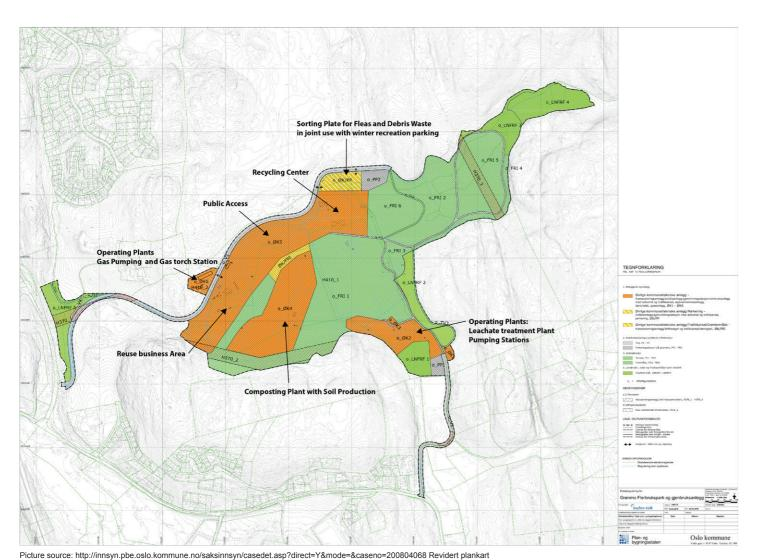




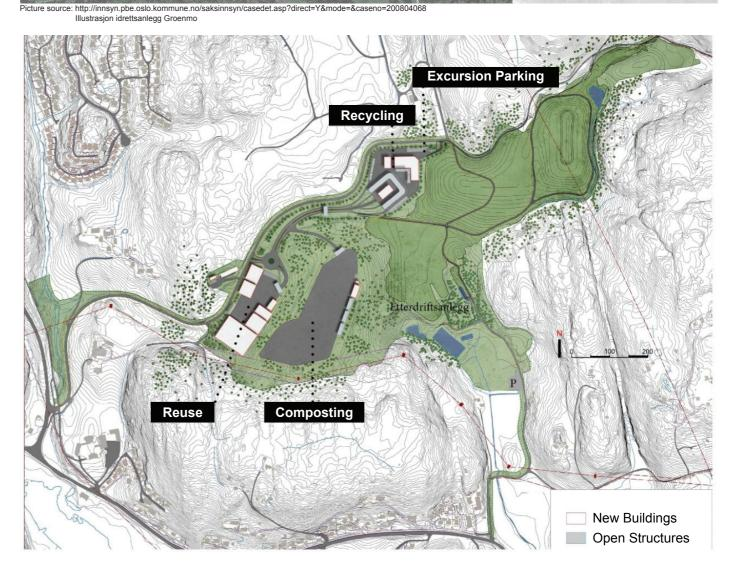
© windfinder.co

Research about the long term plan by the Oslo government





Grønmo Idrettspark ① Markaportal / klubbhus (1500 - 2000kvm) Garderober (200kvm) Treningssenter til golf (500kvm)
- Simulatorer
- Teknisk studio Treningssal (500kvm)
-Styrke / spinning / idrettshall Kafé (200kvm) Kontorplasser (100 kvm) Møterom (100 kvm) Verksted (300 kvm) -Lager – golf / sykkel / ski ② Arena (100-200kvm) b) Arena: langrenn og terrengsykkel (8 - 10.000kvm) ③ Skiskytteranlegg: Standplass / blinker @ BMX (8.000kvm) ③ Korthullsbane/golf treningsområde (32.000kvm) Puttinggreen (3.000kvm) ① Asfaltert lysløype 2.5Km ® Bueskyting Frisbeegolf / minigolf (12 - 14.000kvm) 10 Parkering



Picture source: http://innsyn.pbe.oslo.kommune.no/saksinnsyn/casedet.asp?direct=Y&mode=&caseno=200804068 Planbeskrivelse